REDCAR AND CLEVELAND BOROUGH COUNCIL

DO I REQUIRE PLANNING PERMISSION?

PART 1 YOUR DETAILS

NAME: ADDRESS:

POSTCODE: DAYTIME TELEPHONE NO: E-MAIL ADDRESS:

ADDRESS OF PROPOSED WORKS:

PART 2 INFORMATION ABOUT THE PROPOSED WORKS

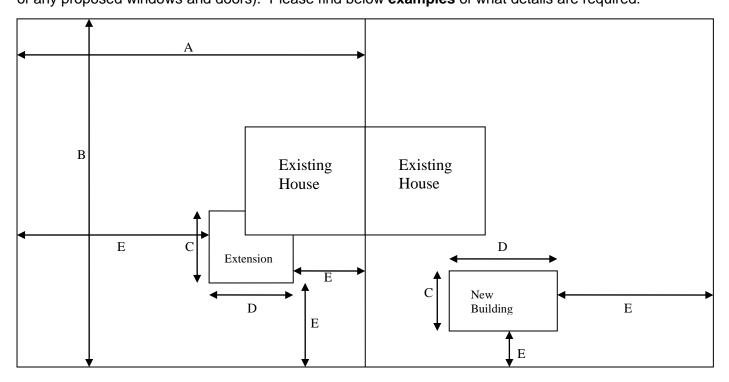
| Description of the proposed works (e.g. re | ear conservatory, single storey extension at side): |
|--|---|
| External measurements of the proposed w | vorks (in metres) : |
| Length: | Width: |
| Height to ridge: | Height to eaves: |

| If this enquiry includes roof alterations, will any part of the proposed work be higher than the existing roof? | Yes | No |
|---|-----|----|
| Will any part of the proposed work encroach onto neighbours land? | Yes | No |

| Type of property | | | |
|------------------|---------------|------------|------------|
| □ House | □ Bungalow | □ Flat | Commercial |
| Detached | Semi-Detached | □ Terraced | □ Land |

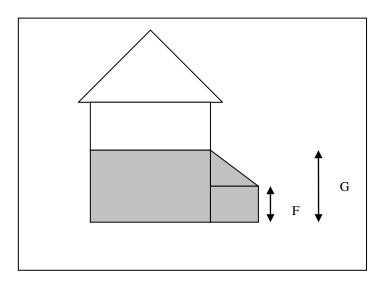
PART 3 PLANS REQUIRED

Please provide, in the space below, a block plan showing the proposed work in relation to: existing dwelling (including any previous extensions), detached buildings (garages, sheds etc), site boundaries, roads/footpaths (to include distances to each) and elevation drawings of the proposal (showing the position of any proposed windows and doors). Please find below **examples** of what details are required:



PLAN VIEW


- A Plot Width
- B Plot Length
- C Length
- D Width
- E Distance from boundaries



ELEVATIONS

- F Height to eaves
- G Height to ridge

PLAN VIEW



ELEVATIONS

| | | | T | | | | | | | | | | | | TT | | | | | | | | TT | | | | | | | | | | | | TT | |
|------------------|---------------|---|-----------|---|---|---|---|----|---|----------|---------------|---|----|---|----------|---|----------|---|----------|---------------|---|----------|----|---|--------------|----|----------|----|----------|---|-----------|---------------|---|----------|-------------------------|---------------|
| | | | \vdash | | | + | | + | - | \vdash | + | - | + | - | + | - | \vdash | | - | ++ | | | + | - | + | - | | - | | | \vdash | + | | \vdash | ++ | + |
| | \rightarrow | | \vdash | | | + | | + | _ | \vdash | + | - | + | _ | + | _ | \vdash | | | ++ | | | + | - | + | - | | - | | | \vdash | + | _ | \vdash | ++ | |
| | \rightarrow | _ | \vdash | | | | | + | _ | | \rightarrow | _ | + | _ | \vdash | _ | | | | \rightarrow | | | + | | + | _ | | - | | | | \rightarrow | _ | \vdash | \downarrow | |
| | | | | | | | | | | | | | | | | | | | | | | | | | | | | | | | | | | | | |
| | | | | | | | | | | | | | | | | | | | | | | | | | | | | | | | | | | | | |
| | | | | | | | | | | | | | | | | | | | | | | | | | | | | | | | | | | | \square | |
| | | | \vdash | | | | | ++ | - | \vdash | | - | ++ | - | ++ | - | | | | ++ | | | ++ | | ++ | - | | + | | | \vdash | ++ | | | ++ | |
| | | | \vdash | + | | + | | ++ | | \vdash | + | - | ++ | + | ++ | | \vdash | | | ++ | | | ++ | - | ++ | +- | \vdash | + | | - | \vdash | ++ | | \vdash | ++ | +- |
| | | - | \vdash | | - | + | | ++ | - | \vdash | + | - | ++ | + | ++ | - | \vdash | | - | ++ | | | ++ | - | ++ | - | \vdash | - | | | \vdash | + | - | \vdash | ++ | \rightarrow |
| | | _ | \vdash | | | | | + | _ | | | _ | + | _ | + | _ | | | _ | | | | + | | + | - | | - | | | | | _ | \vdash | ++ | |
| | | _ | | | | | | | | | | | | | | | | | | | | | | | | | | | | | | | | | \downarrow | |
| | | | | | | | | | | | | | | | | | | | | | | | | | | | | | | | | | | | | |
| | | | | | | | | | | | | | | | | | | | | | | | | | | | | | | | | | | | | |
| | | | | | | | | | | | | | | | | | | | | | | | | | | | | | | | | | | | | |
| | | | | | | | | ++ | - | \vdash | + | | ++ | - | ++ | - | | | | ++ | - | | + | - | ++ | - | | - | | | \vdash | | | | ++ | + |
| $\left \right $ | | | \vdash | | - | + | - | ++ | - | \vdash | ++ | - | ++ | + | ++ | - | \vdash | | - | ++ | - | | ++ | + | ++ | - | | - | | | | | - | \vdash | ++ | + - |
| $\left \right $ | | - | \vdash | | | + | | ++ | - | | + | - | ++ | - | ++ | - | | | + | ++ | | | + | - | ++ | - | | - | | | \vdash | | - | \vdash | ++ | ++ |
| | | _ | | | | | | + | - | \vdash | + | - | + | - | + | _ | \vdash | | | ++ | | | + | - | + | - | | - | | | \vdash | + | | \vdash | ++ | + |
| | \rightarrow | | | | | | | + | _ | | + | | | | | | | | | | | | + | | | | | _ | | | | + | | \vdash | $\downarrow \downarrow$ | |
| | | | | | | | | | | | | | | | | | | | | | | | | | | | | | | | | | | | | |
| | | | | | | | | | | | | | | | | | | | | | | | | | | | | | | | | | | | | |
| | | | | | | | | | | | | | | | | | | | | | | | | | | | | | | | | | | | | |
| | | | | | | | | | | | | | | | | | | | | | | | | | | | | - | | | | | | | ++ | |
| | | _ | ++ | | | + | | ++ | - | \vdash | + | - | ++ | + | ++ | - | | | - | ++ | | | ++ | - | ++ | - | | - | | | \vdash | + | - | \vdash | ++ | |
| | | - | \vdash | | - | + | | ++ | - | \vdash | + | - | ++ | + | ++ | - | \vdash | | - | ++ | | | ++ | - | ++ | - | \vdash | +- | | - | \vdash | + | | \vdash | ++ | + |
| | | | \vdash | | | + | | + | | \vdash | + | | ++ | - | + | | \vdash | | | ++ | | | + | - | ++ | - | \vdash | - | | - | \vdash | + | _ | \vdash | ++ | \rightarrow |
| | \rightarrow | _ | \vdash | | _ | | | + | _ | \vdash | + | _ | + | _ | + | _ | | | _ | + $+$ | | | + | _ | ++ | _ | | - | | | \vdash | \rightarrow | _ | \vdash | ++ | |
| | | | | | | | | | | | | | | | | | | | | | | | | | | | | | | | | | | | \downarrow | |
| | | | | | | | | | | | | | | | | | | | | | | | | | | | | | | | | | | | | |
| | | | | | | | | | | | | | | | | | | | | | | | | | | | | | | | | | | | | |
| | | | | | | | | | | | | | | | | | | | | | | | | | | | | | | | | | | | | |
| | | | \vdash | | | | | | | | | | | | | | | | | | | | | | | | | - | | | | | | | ++ | |
| | | - | ++ | + | | + | | ++ | - | | + | | ++ | - | ++ | - | | | + | ++ | | | ++ | - | ++ | - | | - | | | \vdash | + | | \vdash | ++ | + |
| $\left \right $ | | - | \vdash | + | | + | | ++ | - | \vdash | + | - | ++ | - | ++ | - | | | \vdash | ++ | - | | + | - | ++ | - | \vdash | - | | | \vdash | + | - | \vdash | ++ | + |
| | | - | \vdash | | | | | + | - | | + | - | + | + | + | - | | | - | + | | | + | + | + | - | | - | | | | + | + | \vdash | ++ | + |
| | | _ | \vdash | | | | | + | _ | \vdash | + | _ | + | _ | + | _ | \vdash | | | + | | | + | _ | + | - | | - | | | \vdash | + | _ | \vdash | ++ | \rightarrow |
| | | | | | | | | | | | | | | | | | | | | | | | | | | | | | | | | | | | $\downarrow \downarrow$ | |
| | | | | | | | | | | | | | | | | | | | | | | | | | | | | | | | | | | | | |
| | | | | | | | | T | | | | | | | T | | | | | T | | | T | | T | | | | | | ΓT | | | | TT | |
| | | | | | | | | | | | | | | | | | | | | | | | | | | | | | | | | | | | | |
| | | | | | | + | | ++ | - | | + | | ++ | | ++ | - | | | | ++ | | | + | - | ++ | - | | - | | | \vdash | | | | ++ | + |
| $\left \right $ | | | ++ | | - | | - | ++ | - | \vdash | ++ | - | ++ | + | ++ | - | \vdash | + | - | ++ | - | \vdash | ++ | + | ++ | - | \vdash | - | | | \vdash | ++ | + | \vdash | ++ | ++ |
| $\left \right $ | | - | \vdash | | - | + | - | ++ | - | \vdash | + | - | ++ | - | ++ | - | \vdash | | \vdash | ++ | - | | + | - | ++ | - | | - | | | \vdash | + | | \vdash | ++ | + |
| | \rightarrow | _ | \vdash | + | | + | | + | - | \vdash | + | _ | + | _ | + | _ | \vdash | | | ++ | | | + | - | + | - | | - | \vdash | | \vdash | + | _ | \vdash | ++ | + |
| | | | \square | | | | | | _ | | + | | + | | | _ | | | | + | | | + | _ | \downarrow | _ | | - | | | \square | | | \vdash | $\downarrow \downarrow$ | |
| | | | | | | | | | | | | | | | | | | | | | | | | | | | | | | | | | | | | |
| | | | | | | | | | | | | | | | | | | | | | | | | | | | | | | | | | | | | |
| | | | | | | | | | | | | | | | | | | | | | | | | | | | | | | | | | | | | |

Materials

| | Existing (where applicable) | Proposed | Not applicable |
|-------------------------------------|-----------------------------|----------|-------------------|
| Walls | | | |
| Roof | | | |
| Windows | | | |
| Vehicle access/hard- standing | | | |

PART 4 Confirmation of enquiry

| Checklist: | |
|---|--|
| Plan view | |
| Elevations | |
| Site Location Plan (showing your property in relation to boundaries, roads, footpaths and neighbouring properties) | |

Signed: Date:

Please return the completed form to Development Management, Regeneration Directorate, Redcar and Cleveland House, Kirkleatham Street, Redcar, Yorkshire TS10 1YA.

Redcar and Cleveland House, Kirkleatham Street, Redcar , Yorkshire 1510 11A.

Failure to complete the form in full will result in the Council not being able to determine the enquiry.

| For Official Use Only | | | | | |
|------------------------|----------------|----|-----------------|-----|----|
| | Yes | No | | Yes | No |
| PD Rights Removed | | | Listed Building | | |
| Conservation Area | | | Article IV | | |
| Application required u | ng Regulations | | | | |